## Meteor Activity Outlook for February 19-25, 2022

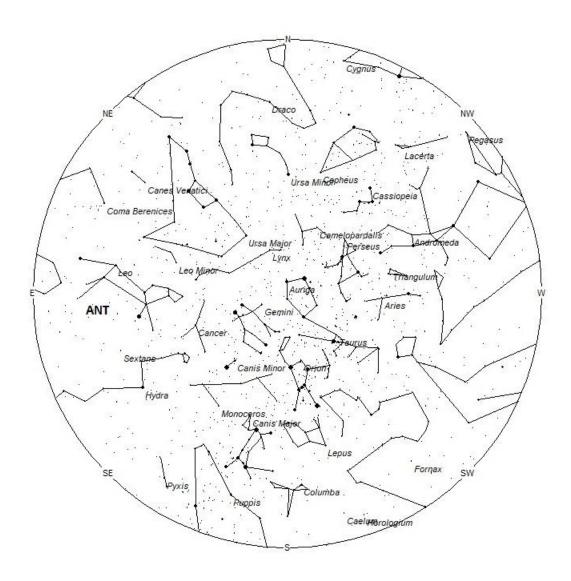


Rick Matthias captured this double bursting fireball on December 14, 2021 at 3:38 EST (8:38 UT) from Salem, Massachusetts, USA. This was most likely a member of the Geminid meteor shower, which peaked in intensity that morning. ©Rick Matthias

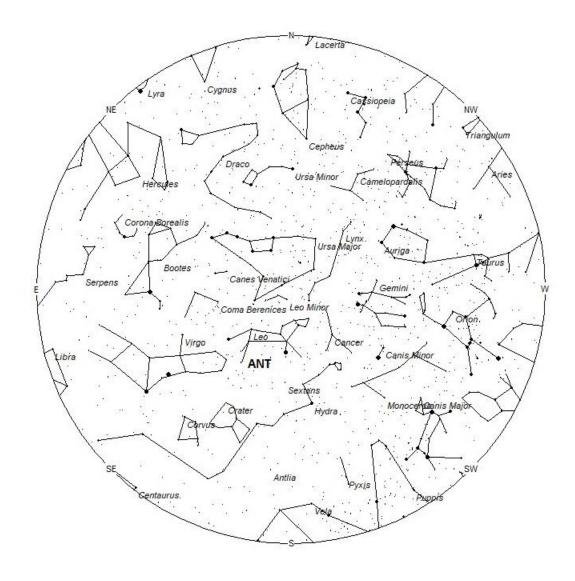
During this period, the moon reaches its last quarter phase on Wednesday February 23rd. At that time the moon lies 90 degrees west of the sun and rises near 01:00 local standard time (LST). This weekend the waning gibbous moon will rise during the evening hours and will spoil the sky for meteor viewing the remainder of the night. The estimated total hourly meteor rates for evening observers this week is near 2 no matter your location. For morning observers, the estimated total hourly rates should be near 3 as seen from mid-northern latitudes (45N) and 6 as seen from tropical southern locations (25S). The actual rates will also depend on factors such as personal light and motion perception, local weather conditions, alertness, and experience in watching meteor activity. Rates during this period are reduced due to strong moonlight. Note that the hourly rates listed below are estimates as viewed from dark sky sites away from urban light sources. Observers viewing from urban areas will see less activity as only the brighter meteors will be visible from such locations.

The radiant (the area of the sky where meteors appear to shoot from) positions and rates listed below are exact for Saturday night/Sunday morning February 19/20. These positions do not change greatly day to day so the listed coordinates may be used during this entire period. Most star atlases (available at science stores and planetariums) will provide maps with grid lines of the celestial coordinates so that you may find out exactly where these positions are located in the sky. I have also included charts of the sky that display the radiant positions for evening, midnight, and morning. The center of each chart is the sky directly overhead at the appropriate hour. These charts are oriented for facing south but can be used for any direction by rotating the charts to the desired direction. A planisphere or computer planetarium program is also useful

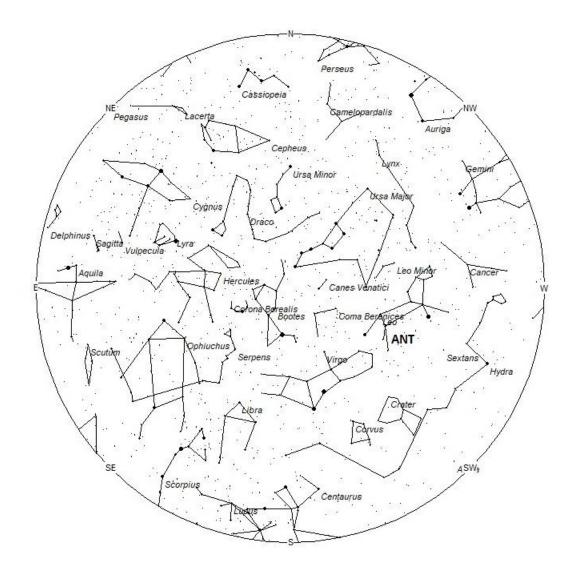
in showing the sky at any time of night on any date of the year. Activity from each radiant is best seen when it is positioned highest in the sky, either due north or south along the meridian, depending on your latitude. It must be remembered that meteor activity is rarely seen at the radiant position. Rather they shoot outwards from the radiant, so it is best to center your field of view so that the radiant lies at the edge and not the center. Viewing there will allow you to easily trace the path of each meteor back to the radiant (if it is a shower member) or in another direction if it is sporadic. Meteor activity is not seen from radiants that are located far below the horizon. The positions below are listed in a west to east manner in order of right ascension (celestial longitude). The positions listed first are located further west therefore are accessible earlier in the night while those listed further down the list rise later in the night.



Radiant Positions at 8:00pm Local Standard Time



**Radiant Positions at Midnight Local Standard Time** 



Radiant Positions at 4:00am Local Standard Time

This source of meteoric activity is expected to be active this week.

## Details of each source will continue next week when viewing conditions are more favorable

You can keep track of the activity of these meteor showers as well as those beyond the limits of visual observing by visiting the NASA Meteor Shower Portal available at: <a href="https://meteorshowers.seti.org/">https://meteorshowers.seti.org/</a> You can move the sky globe to see different areas of the sky. Colored dots indicate shower meteors while white dots indicate sporadic (random) activity. The large orange disk indicates the position of the sun so little activity will be seen in that area of the sky.

SHOWER	CELESTIAL POSITION		CULMINATION	HOURLY RATE	CLASS
	RA (RA in Deg.) DEC	Km/Sec	Local Standard Time	North- South	
Anthelion (ANT)	 10:56 (164) +07	30	01:00	1 - 1	II